

ANDERSON TOWNSHIP DEVELOPMENT UPDATE

Township 101 February 2024

OVERVIEW

- ► Recent/ Current Township Planning Efforts
- Private Development Activity in the Community
- ► Anderson Township Capital Improvement Projects
- ► Township Property
- Questions & Comments







RECENT / CURRENT TOWNSHIP PLANNING EFFORTS

- Anderson Center Station Redevelopment
- Clough Pike Corridor Study
- ► Kellogg Gateway Study
- Comprehensive Plan Update
- Anderson Plan Implementation Committee
- ► Anderson Trails Plan Update








ANDERSON CENTER STATION REDEVELOPMENT

- Anderson Center Station Park & Ride constructed in 2005 and 2006 as permanent home for METRO riders
- Groundswell of demand for development opportunities in the center of the community – sought interest from developers for a public / private development – 4 proposals received
- ► Facilitate development of "Downtown Anderson", to add living to shopping, dining, work, and entertainment
- ► Hills Properties acquired site in late 2021 and is building a 224-unit upscale apartment community, which contains public parking / park and ride
- Construction on schedule target opening in early
 2025



CLOUGH PIKE CORRIDOR STUDY

- Clough Pike is a key east-west 6-mile corridor in Anderson
- Survey issued in summer 2019 resulted in variety of concerns, ideas, suggestions, etc. from 800+ participants in an online survey
- ► The Study, adopted in January 2021, focused on:
 - ► Traffic signal operations
 - ► Travel patterns & turning movements
 - Potential opportunities for intersection improvements and nonmotorized transportation
- Implementation efforts already included signal system upgrade and coordination, backplates on traffic signals, surface pavement changes on crash-prone curves, sidewalks near Muskegon, and pavement marking upgrades in 2022
- ► Grants secured to fund high priority projects at intersections with Newtown Roads and Endovalley/Juilf's Park plans being finalized



KELLOGG GATEWAY STUDY

- Anderson Township's Ohio Riverfront Plan established several goals aimed at strengthening the function, appearance and economic potential of the area
- Discussions have centered on the Kellogg Avenue interchange (located in the City of Cincinnati) and surrounding gateways into the Township and California
- ► Initial study, began in early 2020, and was adopted in the fall of 2021 by the Township and Hamilton County
- ► Implementation efforts are underway, with assistance from Kleingers Group on interchange improvements, streetscaping, traffic management, and road flooding
- Construction on Phase 1, interchanges underway and continue through summer 2024








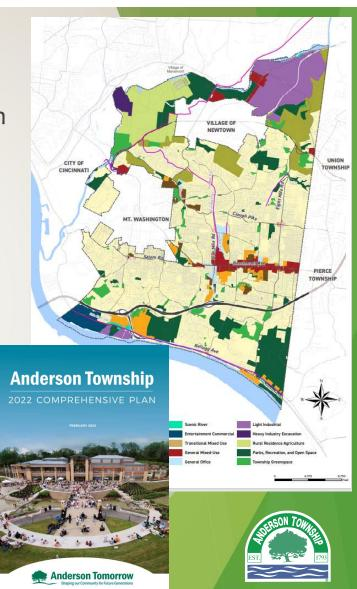
PUBLIC ART MASTER PLAN & APPENDIX

- ▶ Initiated by the WeTHRIVE! Anderson Committee
- Comprehensive look at the existing art in the Township, potential public locations, as well as funding opportunities
- ▶ Plan was adopted by the Township last December
- Plan will serve as a guide for staff when requests for murals/public art are introduced, and staff/committee is now pursuing implementation options, including the Kellogg area and key locations on the Trails network (2 of 5 Key Areas)
- Art piece has been selected for Kellogg Gateway Implementation (photo on right, Artist: NK Design), in 2024



COMPREHENSIVE PLAN UPDATE

- Anderson Township adopted its first Comprehensive Plan in 2005, which was updated in 2011, and 2016
- ► The 5-Year Update to this planning document, which guides overall land use policy and planning decisions for the Township, kicked off in early 2021
- ► In May 2021, more than 1,378 people, including 741 HS students participated in the online survey and virtual public meetings that focused on the future of Anderson Township
- ▶ Plan adopted by Anderson Township in early 2022
- ► Implementation efforts underway, plan guides those efforts as well as land use and other decision-making



NEW COMPREHENSIVE PLAN IMPLEMENTATION COMMITTEE

- ► A combination of the Economic Development, WeTHRIVE! and TAC subcommittees
- ► Purpose of the committee is the production and development of initiatives for each goal in the 2022 Comprehensive Plan
- ▶ Held the first meeting on Monday, February 5th



Anderson Township Update

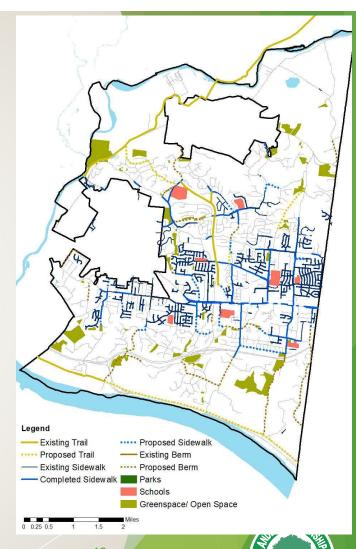






ANDERSON TRAILS PLAN UPDATE

- ► Focus Area Township-wide, both local connections and regional trails network
- ➤ Status Original Plan approved in 1999, with subsequent updates in 2002, 2005, 2009, 2013 & 2018
- Award winning plans as recognized by the Ohio Planning Association and Hamilton County Regional Planning Commission
- ➤ Contains recommendations for sidewalks, trails, bike routes, natural paths, widened berms, pedestrian lanes and crosswalk improvements based on prior studies and public input during 2022
- Plan was adopted in the summer of 2023 and implementation efforts have begun



PRIVATE DEVELOPMENT ACTIVITY

- Completed New Construction/Renovation
- New Building Tenants/Expansions Under Construction
- ► Subdivisions Under Development
- Other Approved Subdivisions in Plan Review












COMPLETED NEW CONSTRUCTION / RENOVATION

- Cutting Edge Flooring (8112 Beechmont Avenue)
- CrossCountry Mortgage (7231 Beechmont Avenue)
- ► Fyzical Therapy & Balance Center (7231 Beechmont Avenue)
- Acute Hearing Anderson (7695 Beechmont Avenue)
- Panera (8501 Beechmont Avenue)
- Ameristop (7864 Beechmont Avenue)
- Milk Jar Café (7860 Beechmont Avenue)
- Chic Nails (7738 Beechmont Avenue)
- ► All in Golf (8184 Beechmont Avenue)
- Peach Cobbler Factory (7578 Beechmont Avenue)
- Extra Space Storage (7900 Beechmont Avenue)
- ► Wandering Monsters (8251 Beechmont Avenue)
- OrthoCincy (7910 Beechmont Avenue)



NEW BUILDING TENANTS / EXPANSION UNDER CONSTRUCTION

- Animal Care Center (8094 Beechmont Avenue)
- LCNB Bank (1270 Nagel Road)
- Mesopotamia (7500 Beechmont Avenue)
- Skytop Apartments (5218 Beechmont Avenue)
- ► Vantage at Anderson Towne Center (7832 Five Mile Road)
- Currito (7870 Beechmont Avenue)
- Fusian (7860 Beechmont Avenue)







SUBDIVISION DEVELOPMENT – HOMES

UNDER CONSTRUCTION

Clough Chase (Clough West of Wolfangel) – 15 Lots

► Traditions (6753 Salem, East of Burney) - 17 Lots

Anderson Valley (West Side of Markley South of Dunn) - 35 Lots

► Enclave at Woodruff – 34 Lots

Parkside Estates (Hopper & Innisfree) – 48 Lots

Parke Place (Ayers Road North Side)- 32 Lots

Waterfront Estates (Ayers Road South Side) – 7 Lots

Carriages at Coldstream (Ayers Road South Side) - 26 Lots



OTHER APPROVED SUBDIVISIONS IN PLAN REVIEW / SITE DEVELOPMENT

Meadows of Mt Carmel (Former Growing Place Church site – Mt. Carmel Rd.) - 11 Lots

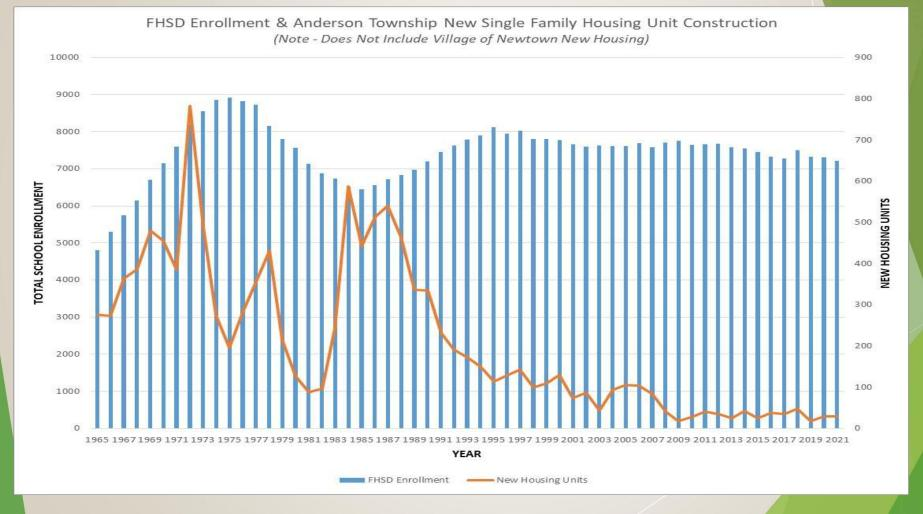
Villas of Cross Creek (West Side of Wolfangel) –.
 35 Lots

- Nagel Village, Phase 1 & 2 (West Side of Nagel Road at Pineterrace) 17 Units
- ► Salem & Brooke 9 Lots
- Reserves of Anderson (Four Mile –East Side) 32 Lots





SINGLE FAMILY DEVELOPMENT CONTEXT





CURRENT CAPITAL IMPROVEMENT PROJECTS

- ► Anderson Trails Regional Improvements
- ► Anderson Trails Completed 2022-2023
- ► Anderson Trails Current Projects
- ► Curb & Sidewalk Repairs
- Roadway Repairs (Non-Township)



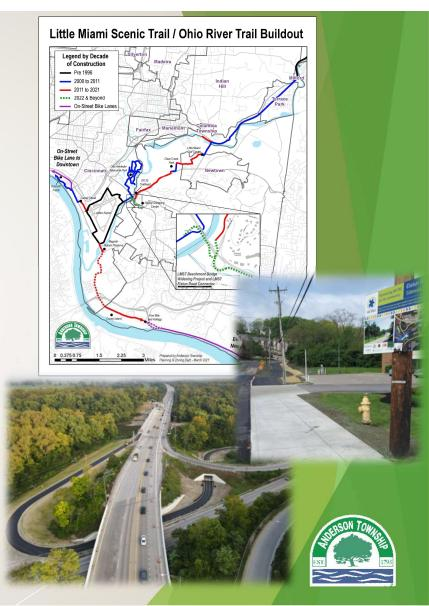




EST. 1793


ANDERSON TRAILS REGIONAL IMPROVEMENTS

- Ohio River Trail (in Cincinnati, but partially funded by Anderson) from Salem to Sutton Roads, opened in 2021
- Little Miami Scenic Trail (LMST) connection to Lunken and Otto Armleder Park, opened in September 2022
- Connection from the LMST to Elstun Road and the Skytop redevelopment site is in engineering utilizing grant funding
 - Beechmont to Spindlehill recently completed
 - Spindlehill to LMST construction planned for 2024
- ► City of Cincinnati is anticipating grant award to assist with trail on the south side of Beechmont Ave. from Elstun Road to Ranchvale (next traffic signal towards Mt. Washington)



ANDERSON TRAILS – COMPLETED 2022-2023

- Portion of Paddison (Woodridge to Beechmont)
- ► Holiday Hills Drive and Clough (Muskegon to Harcourt)
- ► Bartels Road by Turpin High School
- Reconfiguration of Nagel Middle School crosswalk
- Rambling Hills Drive
- ► Elstun Road Beechmont Ave. to Spindlehill
- ► Little Dry Run & Lawyer (to Concordgreen Dr.)
- Updated crosswalk markings near Summit Elementary



ANDERSON TRAILS CURRENT PROJECTS

- Sidewalk or Trail Engineering/Bidding:
 - ► Wolfangel Road near Clough Pike
 - Birney Road near Bennett Road
 - ▶ Voll Road Beechmont to Martha
 - Endovalley & Clough Pike Crossing Signal
 - ► Bartels Road by Turpin High School
 - Elstun Road Spindlehill to Little Miami Trail
 - ► Forestlake to Eight Mile Greenway
- ► Trails Planning underway on:
 - ▶ Beechmont & Voll Crosswalk
 - Pedestrian Activated Beacons (4 Locations)
 - ► Forest Road & Sutton Road Pre-planning Anderson Township Update



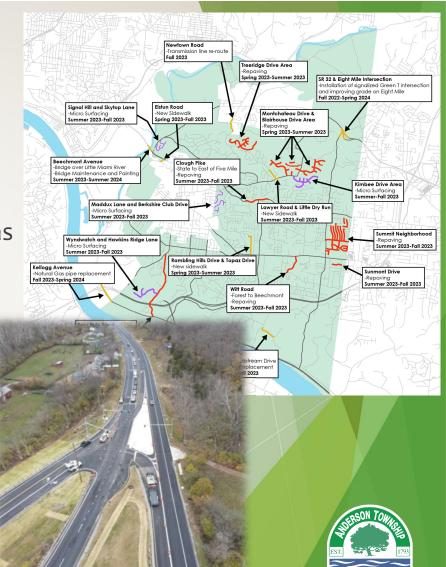
CURB & SIDEWALK REPAIRS

- Anderson Public Works managed curb and sidewalk repairs in 2022, with repaving in 2023, along more than 40 streets
- Extensive road and curb program, approximately \$3.1 Million for 2024
- Additional streets to see pavement maintenance this summer
- ► Trees (for front yard, not for ROW planting) offered to owners along Township project areas over 150 were requested in 2022 and 2023



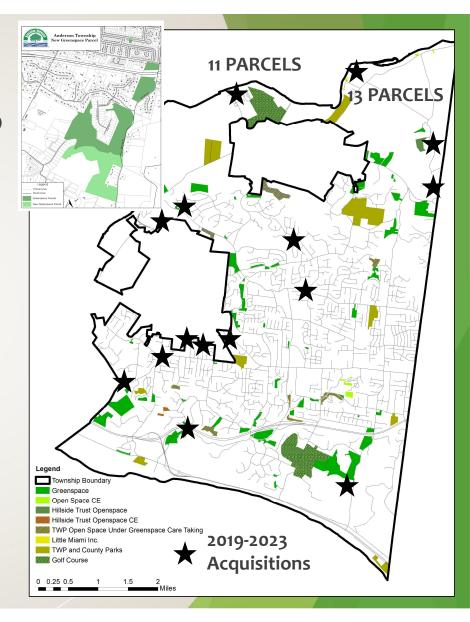
ROADWAY REPAIRS

- ► For 2023, Four Mile, Witt and portions of Clough Pike were resurfaced by the Hamilton County Engineer's Office, Eight Mile south of I-275 planned for 2024
- ▶ Eight Mile & SR 32 Intersection reconfiguration has been completed
- Other electric and gas utility work ongoing across the community by Duke
- Extensive roadwork to the east on SR 32, Old 74, Aicholz Road and others in Union Township



TOWNSHIP PROPERTY

- Township's Greenspace Program began in 1990
 turned 30 Years Old in 2020! Today over 780
 Acres, 72 Properties
- No ongoing levy, but some funds available and program still active (donations, inspections, etc.)
- Manage several hundred additional acres of "non-Greenspace" properties, with pending acquisition of environmentally sensitive or blighted parcels
- Sale of properties that are no longer necessary for Township use, which in turn are key to development/redevelopment



THANK YOU

For more information:

- Contact the Township at 513-688-8400, or email Steve Sievers at ssievers@AndersonTownshipOH.gov or Paul Drury at pdrury@AndersonTownshipOH.gov
- Visit our new website at www.AndersonTownshipOH.gov
- Find us on Facebook at Anderson Township, Ohio, one of the most popular Township Facebook page in the State with nearly 9,700 followers facebook.com/AndersonTownshipOhio/

